



# Wildfire Activity: A Look Back and Outlook for Fall / Winter

The Drought Management Advisory Council
Annual Meeting
September 21st, 2023

Pulp Road Fire, June 2023
Green Swamp Preserve, Pender County
15,670 Acres





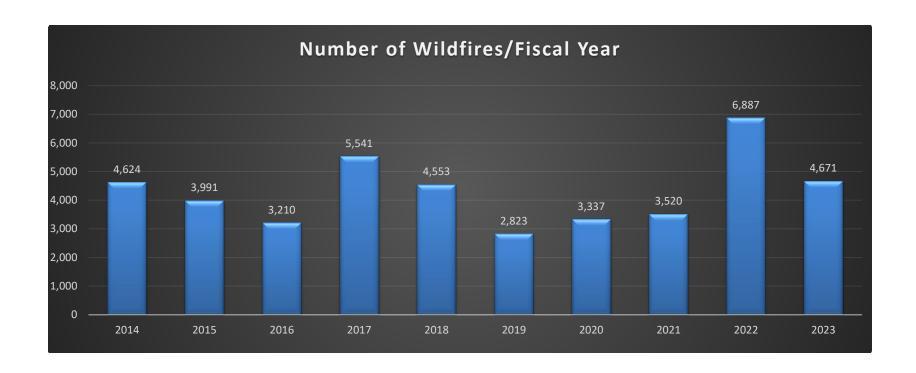
# NC Forest Service Wildfire Activity, ending FY23

FY	Fires	Acres	100+ Acre Fires	100+ Acres Burned	Percent of Total Fires	Percent of Acreage Burned on 100+ Ac. Fires
2014	4,624	13,358	14	4,448	0.3%	33.3%
2015	3,991	9,903	9	2,647	0.2%	26.7%
2016	3,210	18,808	12	11,992	0.4%	63.8%
2017	5,541	79,674	38	69,389	0.7%	87.1%
2018	4,553	13,647	14	5,575	0.3%	40.9%
2019	2,823	6,786	8	1,846	0.3%	27.2%
2020	3,337	7,600	12	2,708	0.4%	35.6%
2021	3,520	9,633	9	3,285	0.3%	34.1%
2022	6,887	26,958	29	11,316	0.4%	42.0%
2023	4,671	69,690	19	59,487	0.4%	85.4%
Total	43,157	256,056	164	172,693	0.4%	67.4%
Average	4,316	25,606	16	12,578	0.3%	43.6%





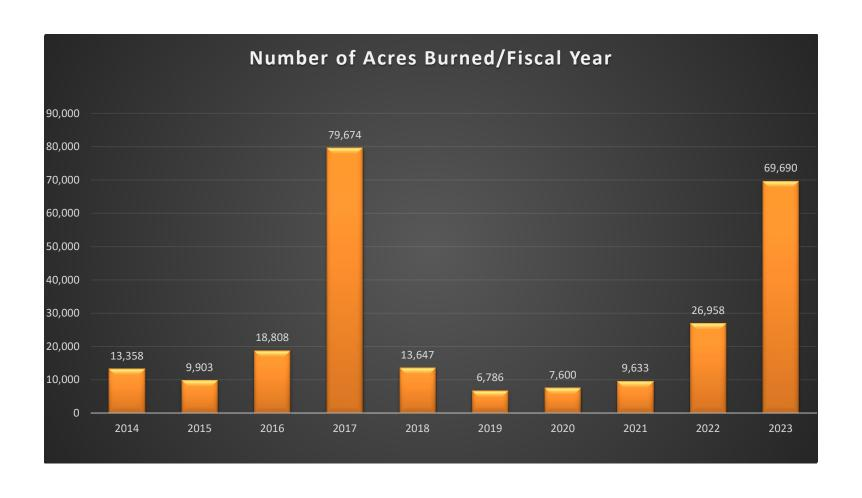
# NC Forest Service Wildfire Activity, FY 14-23







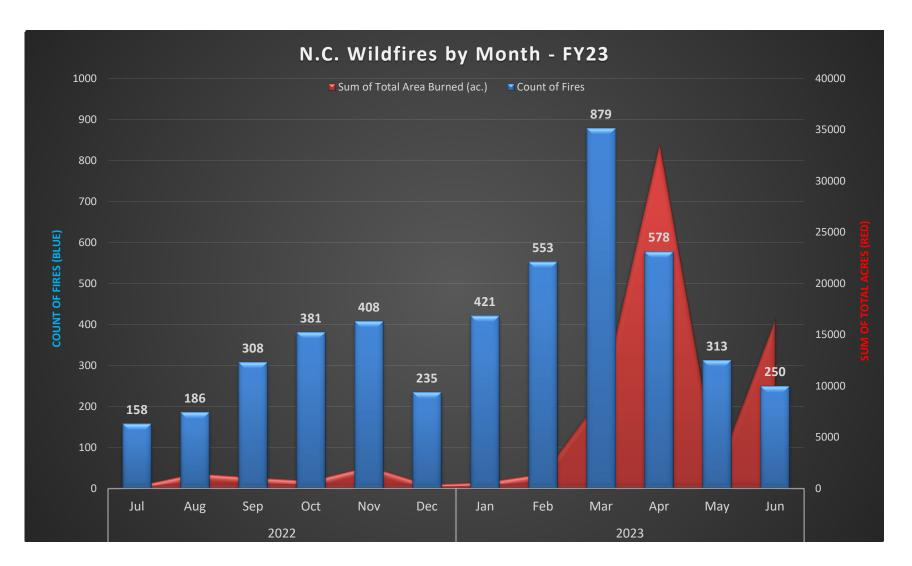
# NC Forest Service Wildfire Activity, FY 14-23







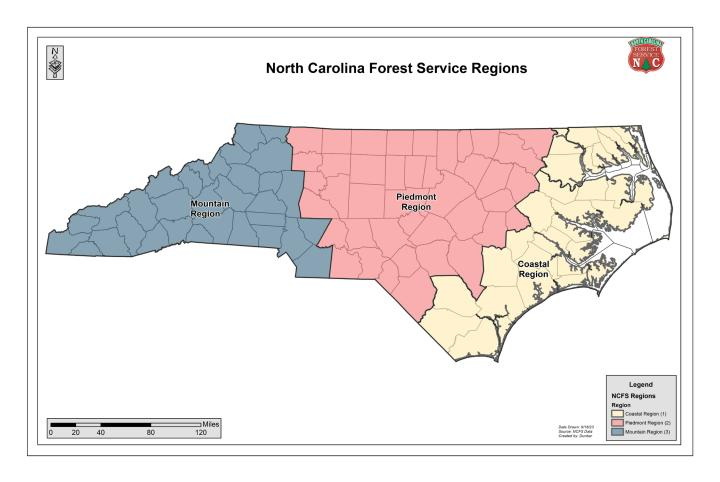
### Wildfires by Month – FY23







### Wildfires by Geographic Area – FY23

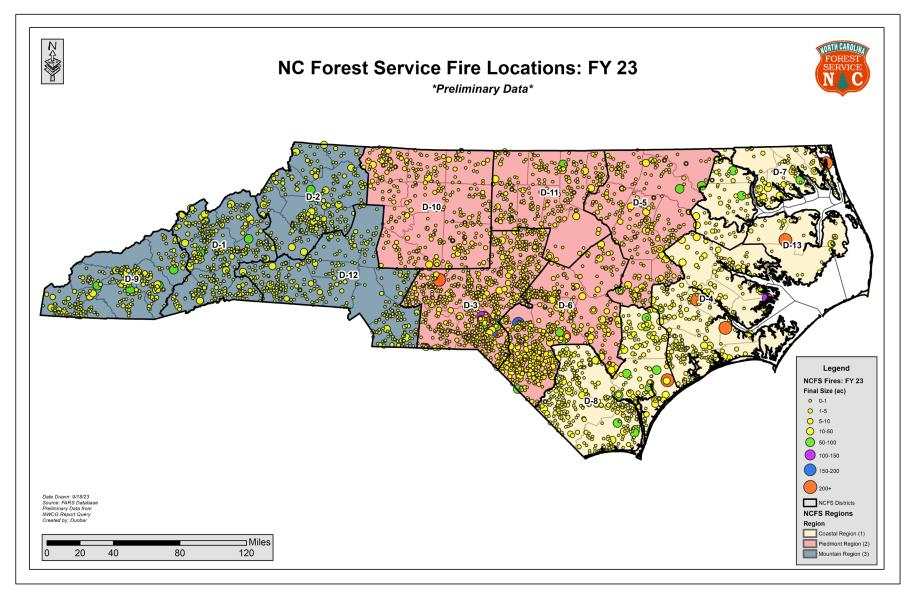


NCFS Region	Wildfire Count	% of Wildfires	Wildfire Acres
Coastal	980	21%	58,301
Piedmont	2,459	53%	8,296
Mountain	1,232	26%	3,093
Total	4,671	100%	69,690





### Distribution of Fires – FY23







## Top 5 Number of Wildfires and Acres Burned – FY23

#### By Fire Count

County	NCFS Region	# of Wildfires	Wildfire Acres
Robeson	Piedmont	233	1,219
Richmond	Piedmont	155	1,377
Montgomery	Piedmont	137	71
Moore	Piedmont	132	376
Chatham	Piedmont	128	137
Total for the 5 counties		785	3,180
% of annual total		17%	5%

#### By Acres

County	NCFS Region	# of Wildfires	Wildfire Acres
Craven	Coastal	36	32,478
Brunswick	Coastal	103	15,974
Tyrrell	Coastal	5	5,282
Pender	Coastal	48	1,642
Richmond	Piedmont	155	1,377
Total for the 5 counties		347	56,752
% of annual total		7%	81%



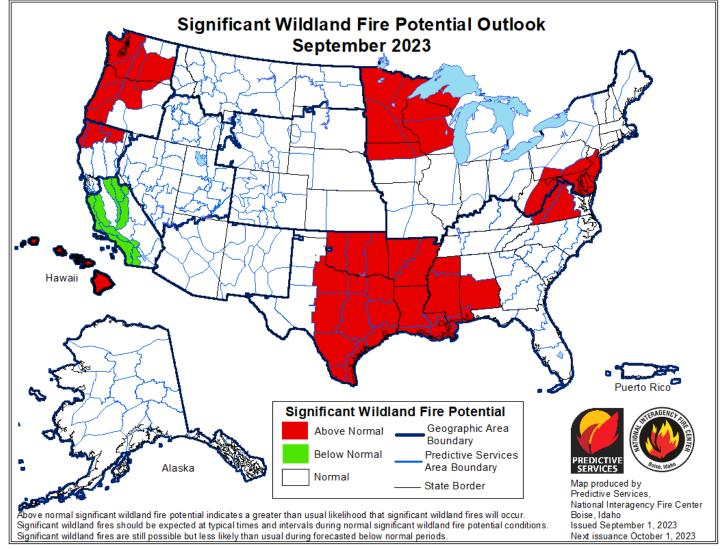


### Wildfires by Cause – FY23

Wildfire Cause	# of Wildfires	% of Wildfires	Wildfire Acres	% of Acres
Camping	63	1.3%	750	1.1%
Children	132	2.8%	85	0.1%
Debris Burning	2,126	45.5%	26,873	38.6%
Incendiary	362	7.7%	650	0.9%
Lightning	42	0.9%	1,302	1.9%
Machine Use	523	11.2%	1,197	1.7%
Miscellaneous	755	16.2%	1,527	2.2%
Railroad	23	0.5%	21	0.03%
Smoking	20	0.4%	6	0.01%
Undetermined	625	13.4%	37,280	53.5%
Total	4,671	100.0%	69,690	100.0%

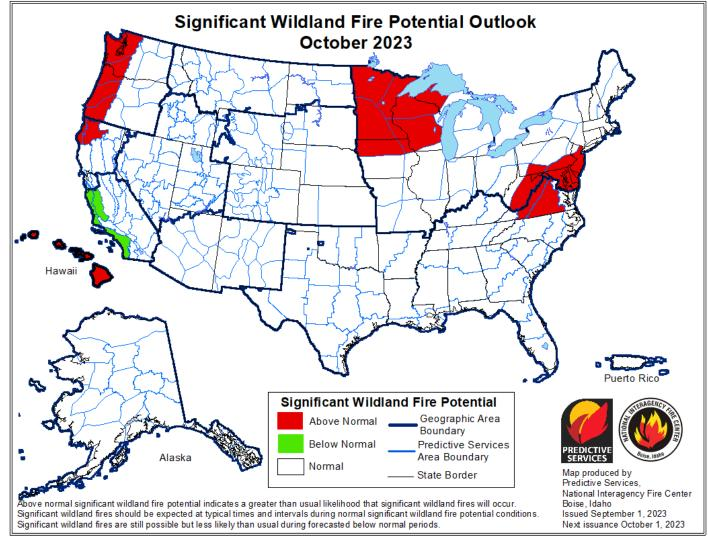






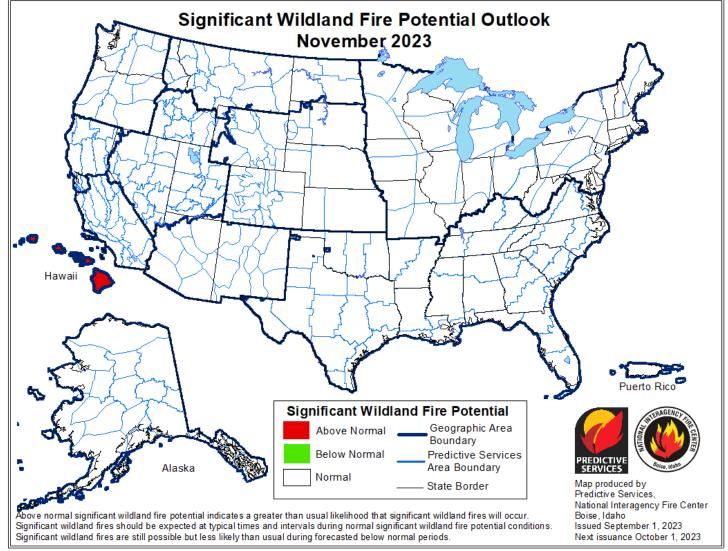






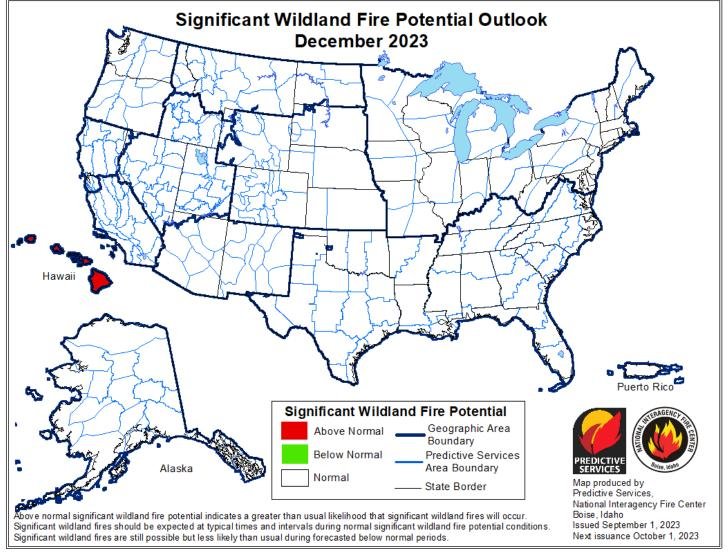














## QUESTIONS?





Jamie Dunbar
Fire Environment Staff Forester

https://www.ncforestservice.gov/